

A Tour of the Past: Barking Sands Army Air Force Base WWII & 1949:

Buildings and Structures

Editor: John Burger Hawaii Range Complex Env. Coord.

A Very Special Thanks

This project is made possible only because of support and contributions from: Tommy Batis, PMRF self-appointed Historian Extraordinaire Judith Bowman, Director, Museums Branch, DPTMS, US Army Garrison, Hawaii John Bennett, Author/Historian and Chronicler John Martin, Mana Resident, Author and Chronicler Stephen Banks, Author and Chronicler DeLoach Cope, VC-66 Pilot Charlie Edwards, VC-66 Pilot Arthur Kiplinger, VC-66 Pilot James Neuman, Historian, CNRH Stefan Alford (PMRF PAO) and MC2 Mathew Diendorf (PMRF APWO) Cultural Resources Staff at NAVEAC Hawaii and NAVEAC Pacific TEC Inc. /AECOM TS Inc./EDAW Inc. – Joint Venture 15th Air Force Wing History Office, Hickam AFB, Pearl Harbor, HI AND IN THE FUTURE: "Contributions from Viewers like You"

WWII Main Gate Now "Ordnance Gate")

Control Tower & Crash/Fire

Mess Hall (Now: BS 281) Warehouse

(Now BS379)

Mess Hall (Now: BS 275)

Warehouse (Now BS 250) Plantation era cemetery for Mana Camp

Water Tanks and Beacon

"Mess Hall" #375

(Future) Imiloa Road Gate

Aerial View of Barking Sands Army Air Base in 1949 - for Orientation looking NW

Aerial View of Barking Sands Army Air Base in 1949 - for Orientation looking SW

Control Tower & Crash/Fire

Motor Pool \& Shops

(Officers and NCOs)

(Enlisted)

Base Operations

Enlisted 2-Story Barracks

Enlisted Mess Halls

Enlisted 2-Story Barracks

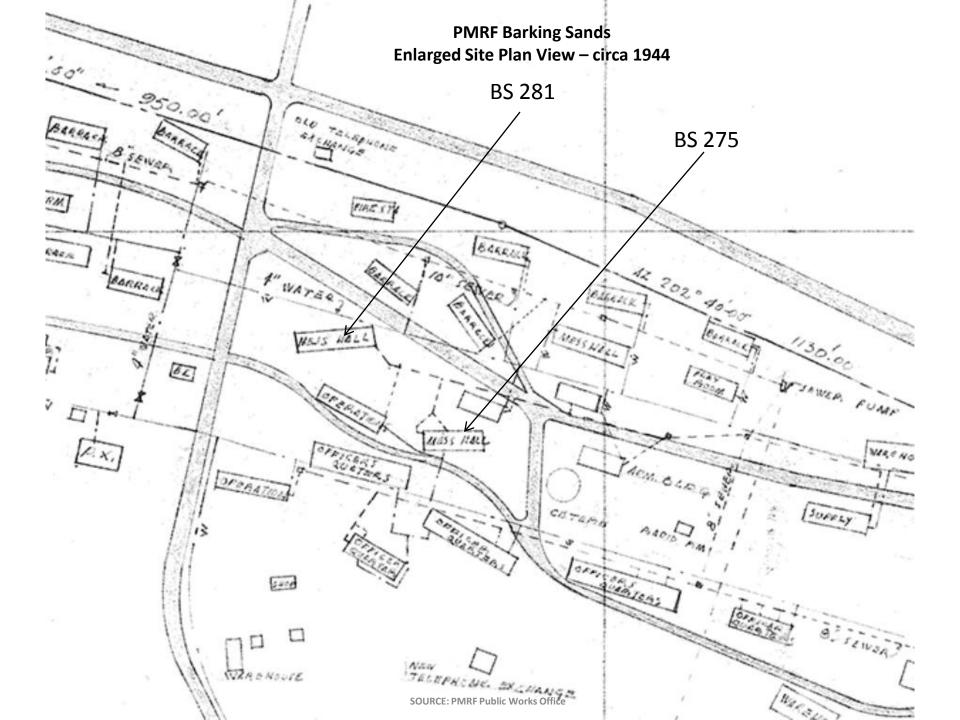
"Mess Hall" #375

Base Radio Station

Water Tanks & Beacon

Warehouse (Now BS379)

> Plantation era cemetery for Mana Camp



PMRF Barking Sands














SOURCE: B&W: 15th Airlift Wing History Office, Joint Base Pearl Harbor-Hickam Color: PMRF Public Works Office and John Burger, PMRF Range Sustainment

Fuel Dispensing Stand 1949


E1 ###



Fuel Farm 2006

1949

SOURCE: B&W: 15th Airlift Wing History Office, Joint Base Pearl Harbor-Hickam Color: PMRF Public Works Office and John Burger, PMRF Range Sustainment





Now: BS 250 (1/2 the building; but all of the loading dock)

2G-OH-S-ISOO RBG I RUG 49-12" 3500 22 04 N-159 42 W-BRRHING SANDS IT.F.B. SOURCE: B&W: 15th Airlift Wing History Office, Joint Base Pearl Harbor-Hickam Color: John Burger, PMRF Range Sustainment

Then: Warehouse

CONTRACTOR







SEE UVER


Then: Warehouse

SOURCE: B&W: 15th Airlift Wing History Office, Joint Base Pearl Harbor Hickam Color: John Burger, PMRF Range Sustainment

(Future) Imiloa Road Gate

1944/1949: Main Gate to Barking Sands (Now: N. Gate aka "Ordnance Gate")

26-0H-5-1500 ABG I AUG 49-12" 3500 22 04 N-159 42 W-BARHING SANDS A.F.B.







Base Operations 1944, **View from Tower**

SOURCE: National Archives and Records Administration, College Park, MD







Base Operations 1949

941-371-6 1500 ABG I AUG 49-BASE OP. BARKING SANDS A.F.B.

26-0H-5-1500 RBG I AUG 49-12" 3500 22 04 N-159 42 W-BARKING SANDS A.F.B.






24/-310-5 ISOC ABG I AUG 49-CON. TOMER-FIRE STA BS. AF

Control Tower & Crash/Fire 1949

26-0H-5-1500 RBG I AUG 49-12" 3500 22 04'N-





26-0H-5-1500 RBG I AUG 49-12" 3500 22 04'N-159 42 W-1941-577-6 1500 RBG I RUG 49-WATER TANK- 15. AFB





26-0H-5-1500 ABG I AUG 49-12" 3500 22 04'N-159 42 W-BARKING SANDS A.F.B.

SOURCE: 15th Airlift Wing History Office, Joint Base Pearl Harbor-Hickam

SEE OVER

Base Radio Station





26-0H-5-1500 RBG / AUG 49-12" 3500 22 04'N-15







QM Service Station

BGI AUG 49-Q.M.GRS.

26-0H-5-1500 RBG I AUG 49-12" 3500 22 04 N-159 42 W-BARHING SANDS A.F.B.



26-0H-5-1500 RB6 / AUG 49-12" 3500 28 04'N-

Parachute Shop

UU:

481-6 ISPO FIBE I RUG 49-T-340-PARACHUTE SHOP - BS. AFB.

WILLE PURCHURST

Tower and C/F

AUG 49-VIEW MTR. POOL. BS. A.F.O.

Motor Pool View

Plumbing Shop

rpentry Shop

Motor Pool Area and Shops





26-0H-5-1500 RBG / AUG 49-12" 3500 22 04'N-159





Carpentry Shop inside Motor Pool Area

941-362-6 1500 RBG I AUG 49- SARP. SHOP-2019 - BS. P.F.B.



26-0H-5-1500 RBG I AUG 49-12" 3500 22 04 N-159 42 W-BARHING SANDS A.F.R.





BARKING SANDS, KAUAI, 1949 1-1-1-1-1

Motor Pool Shop

6-6 1500 ABG IAUG 49 - NITR. POOL SHOP-BS. A.F.

26-0H-5-1500 RBG / AUG 49-12" 3500 22 04 NOISY TE W BININING SANDS MARK






26-0H-5-1500 RB6 / AUG 49-12" 3500 22 04 10-109

Plumbing Shop inside Motor Pool

941-363-6 1500 ABG 1 AUG 49 - PLUMBING SHOP-2017-85.9.F.







B S S 2" STA 8 8 8 8

Storage Garage

DANFIRTH






26-0H-5-1500 RB6 1 AUG 49-12" 3500 22 04'N





26-0H-5-1500 RBG / AUG 49-12" 3500 22 04








hane 1045105 2 6ª ABG I AUG 49-CHAPPEL 360 - BS.A.F.B.

26-0H-5-1500 RBG I AUG 49-12" 3500 22 04'N-139 12 10 BRILAINO STATAS TATE SOURCE: 15th Airlift Wing History Office, Joint Base Hearl Harbor-Hickam









26-0H-5-1500 RB6 1 AUG 49-12" 3500 22 04'N-

Post Exchange POST

941-388-6 1500 ABG / AUG 49- P.X. BLOG A.P.O.966 BS.R.F.B.





CUARTINE CONTINUE

Enlisted Mess Halls

941-479-5 ISDO ABG I AUG 49-T-316-MESS HALL BS. A.F.B.

26-0H-5-1500 RBG I AUG 49-12" 3500 22 04'N-159 72 VY ISMUMINO SHALLS M.T.B.





1944: Admin Bldg 1949: NCO Quarters

26-0H-5-1500 RBG / AUG 49-12" 3500 22 04' N-159





26-0H-5-1500 RBG I AUG 49-12" 3500 22 04'N-159 42 W BHUMING SANDS MAR.





26-0H-5-1500 RB6 / AUG 49-12" 3500 22 04'N-159





1944: Officers' Quarters 1949: NCO Quarters

11-394-6 1500 ABG I AUG 49-N.C.O. 9TRS +85. R.F.B.



Location TBD



26-0H-5-1500 RBG I AUG 49-12" 3500 22 04 N-159 42 W-BARHING SANDS A.F.B.

Location TBD










^{94/~3} General View – Enlisted Barraciks^{85. H.F.B.}

26-0H-S-ISDO REGIAUG 49-12" 3500 28 ANN 159 48 W-BARKING SANDS A.F.R.

Location TBD





947-397-67549 Hag Thus 49-GEN, VIEW BILS' BS-F Bathroom?

2G-OH-S-1500 RBG I AUG 49-12" 3500 22 04'N-159 42 W-BARAING SANDS M.F.B. SOURCE: 15th Airlift Wing History Office, Joint Base Pear Harbor-Hickam

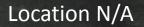






General View – Enlisted Barracks 941-478-6 ISON ABG I AUG 49-GENAVIEW E.M. BKS. BS. A.F.B.

26-0H-5-1500 RBG / AUG 49-12" 3500 22 04'N-139 42 W ISMUNINO SANDS TATES







Typical EM Barracks 941-477-6 1500 RB6 1 AUG 49-7-339-EM BKS. 83. RE8.

26-0H-5-1500 RBG I AUG 49-12" 3500 22 04'N-159 42 W-BARHING SANDS A.F.B.



1944: "Magazine" 1949: "Ammo Storage"

26-0H-5-1500 RBG / AUG 49-12" 3500 22 04'N-129 12 00 1344





1944: Officers' Club 1949: NCO Club

41-387-4 1500 ABG 1 ADS 49 - N.C. O. CLUB - BS. R.F.B.

Location TBD



26-0H-5-1500 RB6 / AUG 49-12" 3500 22 04' N-159

Location TBD



1500 ABG I AUG 49-CHLOR-WATER UNIT. BS. A.F.B.

26-0H-5-1500 RBG I AUG 49-12" 3500 22 04'N-159 42 W-BARHING SANDS A.F.B.





26-0H-5-1500 ABG I AUG 49-12" 3500 22 04'N-1











26-0H-5-1500 RB6 1 AUG 49-12" 3500 22 04 N-109 TE W SHUMINO SANDS TH

Location Unknown

Oil drum storage in revetment (1949)



941-369-6 1500 ABG I AUG 49- OIL STG. AREA-BS.A.F.B.

この-OH-S-ISOO RBG I RUG サター た 3500 22 04 N-159 42 W-BRRHING SANDS R.F.B. SOURCE: 15th Airlift Wing History Office, Joint Base Rearl Harbor-Hickam

Fuel Farm Views (1949)

941-514-6 ISOC ABE I AUG 40-AV.CAS U.G. TRAMS BS. R.F.B.





BARKING SANDS, KAUAI, 1949

Fuel Farm Aerial (1949) Enlarged View









"Storm Damage" (1949) (OR: Tsunami damage, 1946?)

ALC: NO.

941-379-6 1500 ABG IRUS 49 - STORM DMG. BK. SANDS AFG.

26-0H-5-1500 RBG I AUG 49-12" 3500 22 04'N-159 42 W-BARHING SANDS A.F.B.